




BLUE INSIGHT

A digital platform specialized on ocean data in support of science, industry and collaboration

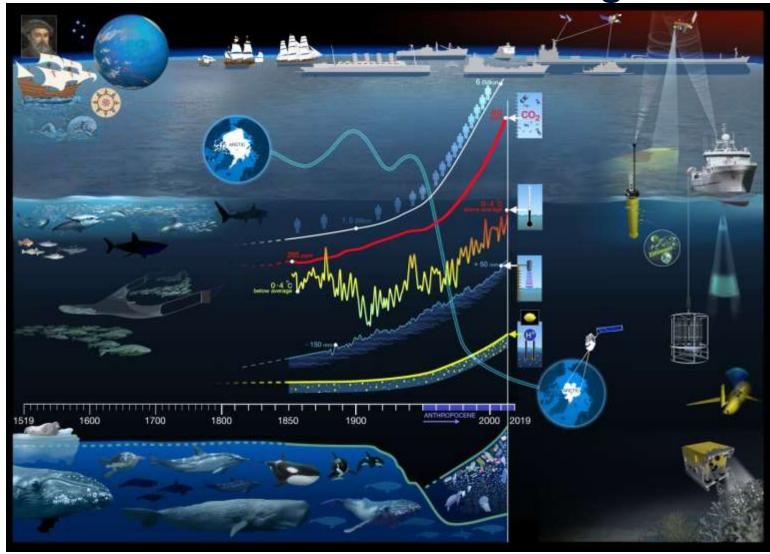
September 29th, 2022 11th FerryBox Workshop, Helmholtz-Zentrum Hereon Geesthacht, GERMANY -and online-

Peer Fietzek, Snr BD Mgr Ocean Science





500 Years of Ocean Change



Source: Glynn Gorick, VLIZ, https://www.seachangeproject.eu/



The Ocean Observing Value chain of the New Blue Economy



End user, societal and economic information needs and requirements related to the ocean



End user and societal services and benefits realized: Ecosystem services, efficiencies, safety, etc.



FerryBox Systems and Ops

Observing technology

- Sensors
- Platforms
- Systems
- Navigation
- Positioning
- Transmission/ Comms tools

Observations

- Measurements
- Operations
- Deployments
- Field services

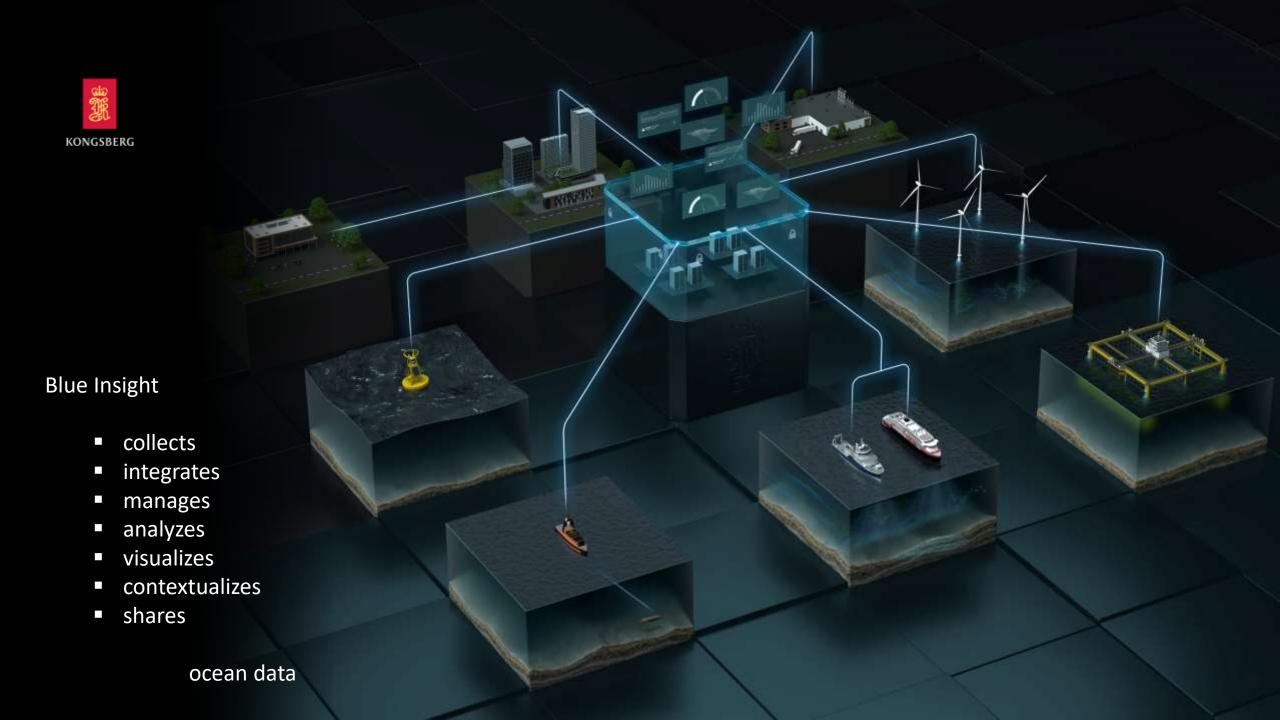
Data

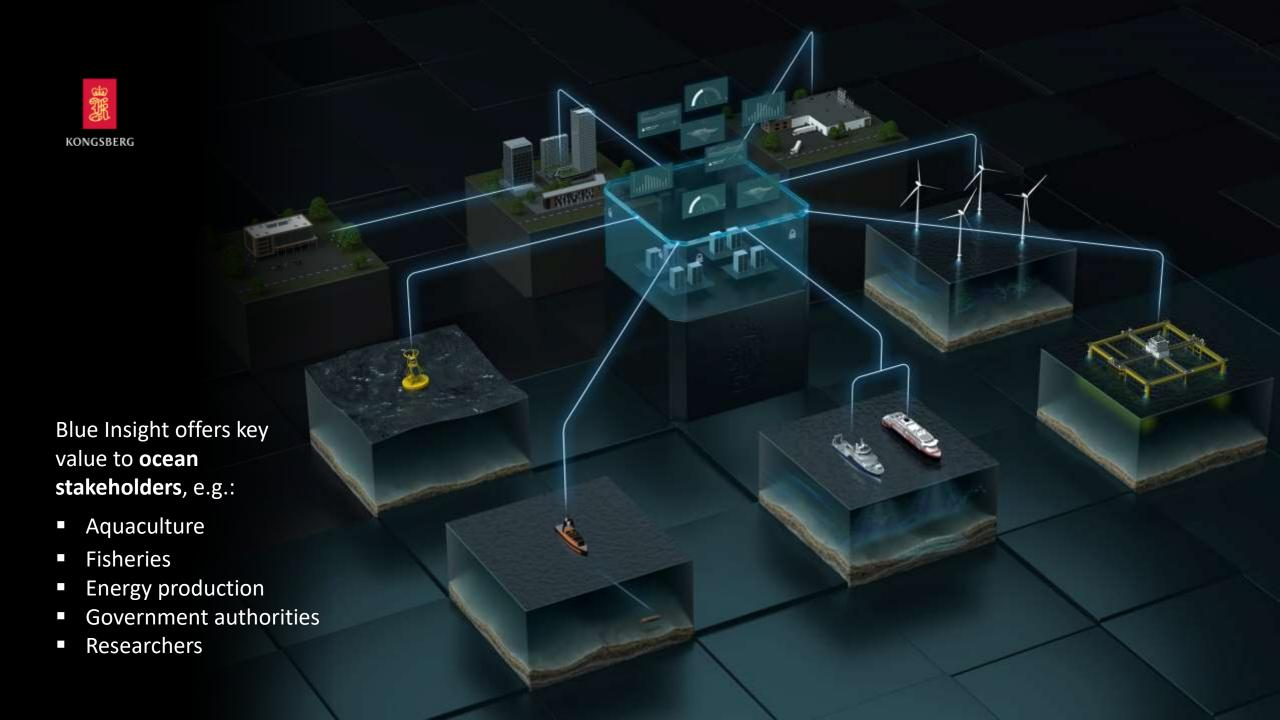
- Management
- Handling/ Transmission
- Visualization
- Storage
- Synthesis
- Sharing


Information delivery

- Prediction
- Analysis / Assessment
- Machine learning / Al
- Product / Service delivery

Blue Insight









One Ocean Expedition

Customer success stories

Challenge

Broadcast live ocean data from a mixture of KM and 3rd party instruments onboard Statsraad Lehmkuhl.

Solution

Efficient data distribution from vessel to the public through sensor fusion.



Sensor Fusion



Data Forwarder





Sensors: Water analyser

FerryBox system and pCO₂ delivered by partners NIVA & UIB







Supporting the VOS Scheme

Challenge

Limited number of Voluntary Observing Ships (VOS) collecting and transmitting meteorologic and oceanographic data automatically to improve:

- Awareness and forecasting of (extreme) weather events
- Safety of life at sea
- Data availability for climate studies

Solution

Automated collection of metocean data onboard a vessel, combination with meta data and seamless transfer to a NOAA ERDDAP (Environmental Research Division's Data Access Program) Server (through NOAA PMEL, i.a.) for ingestion into the Global Telecommunication System (GTS; "openGTS").







Data Forwarder











GLIDER project & Akvaplan-niva

Customer success stories

Challenge

Efficiently manage and collect data from a fleet of unmanned vehicles while providing services to industrial and academic users.

Solution

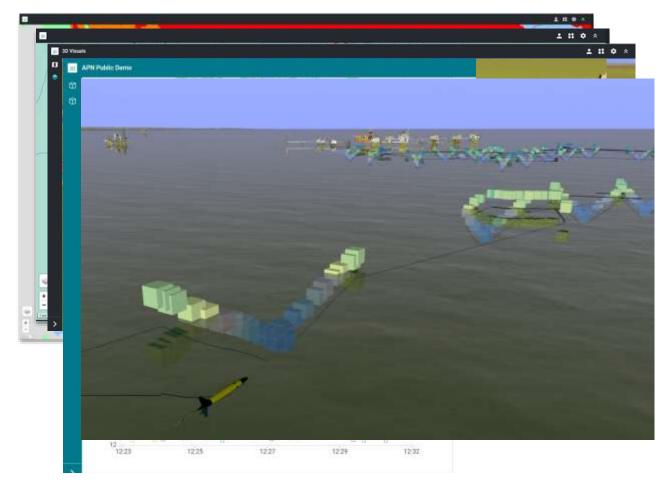
Ocean View, a flexible map-based solution with fleet overview combining real time- and historical data in a map with user selectable input of external layers and objects, such as ice maps, wind, currents etc.



Core



Ocean View





GLIDER project & Akvaplan-niva Customer success stories





NOAA Fisheries / Alaska Fisheries Science Center

Customer success stories

Challenge

NOAA operates an iXBlue DriX USV in tandem with NOAA ships while conducting acoustic-trawl surveys. Scientists need to determine if and when they should instruct the mothership to sample the biomass detected by the USV.

Solution

Enabling remote control and monitoring of EK80 onboard the USV for optimized deployments and data collection to assist decision making.







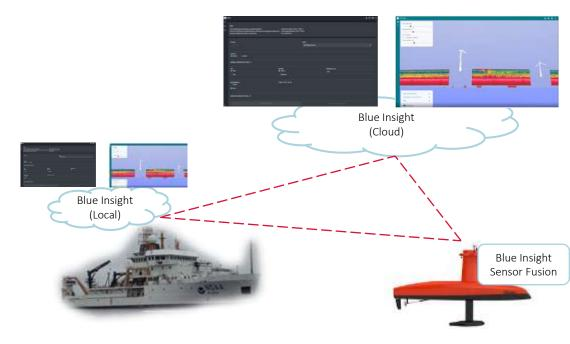
Ocean View



Sensor Remote



Data Forwarder



The solution works over **Iridium** or **MBR** when in range. In order to work over a low-bandwidth link, the solution includes a **data decimation** component.



Seabed 2030 and Mapping

Customer success stories

Challenge

Map the global seafloor by 2030; ingesting donated data to create a public map database.

Solution

Seamless data flows and 1-stop secure solution to allow a large number project stakeholders to work on the data in the cloud (integration of Qimera in Analytics module)









Core

Data Forwarder

Analytics





Frisk Oslofjord 2.0

Customer success stories

- Autonomous robotic operation
 - AUV
 - ROV
 - USV
- Automatic ML Classifiers
- Underwater stations
 - Biomass
 - Currents (ADCP)
 - Chemical

- Utility vessels (School ship, ferries)
 - RV Ny Vigra III
 - RV Rognfjell
- Ecological Digital Twin solutions
 - UiO
 - Institute of Marine Research























Ocean View

Analytics







Data Forwarder





Oslofjorden: - Fakta ha

Bred enighet om



Modules - Overview







Core



Sensor Remote



Ocean View

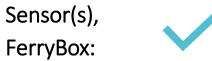


Analytics



Data Forwarder

Collect onboard data and make it cloud ready



Cloud framework: Security, storage, dashboards



Sensor status and remote control



Web-based

2D and 3D

visualizations



Automated QC

and analysis;

machine learning

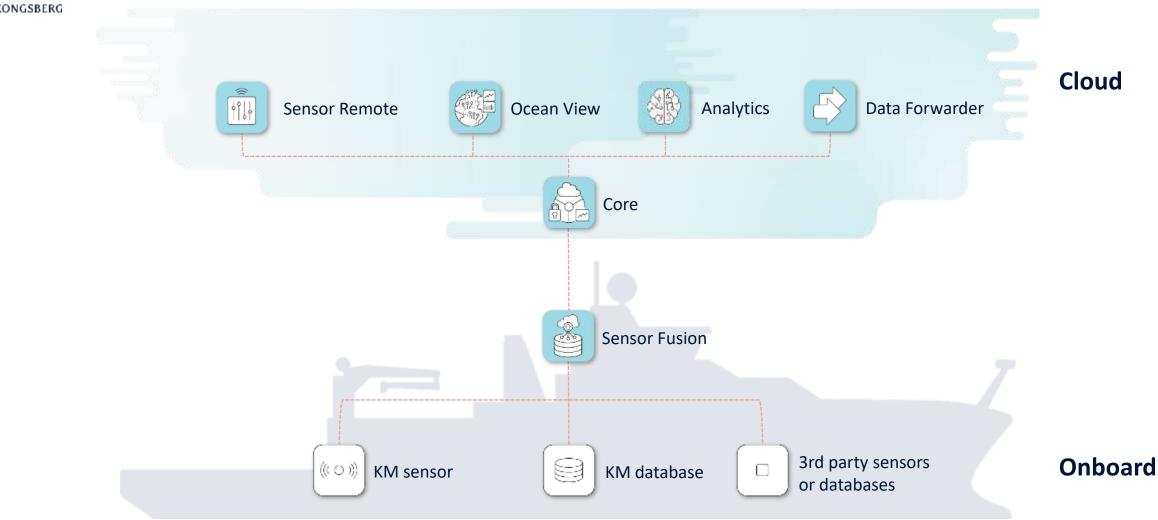


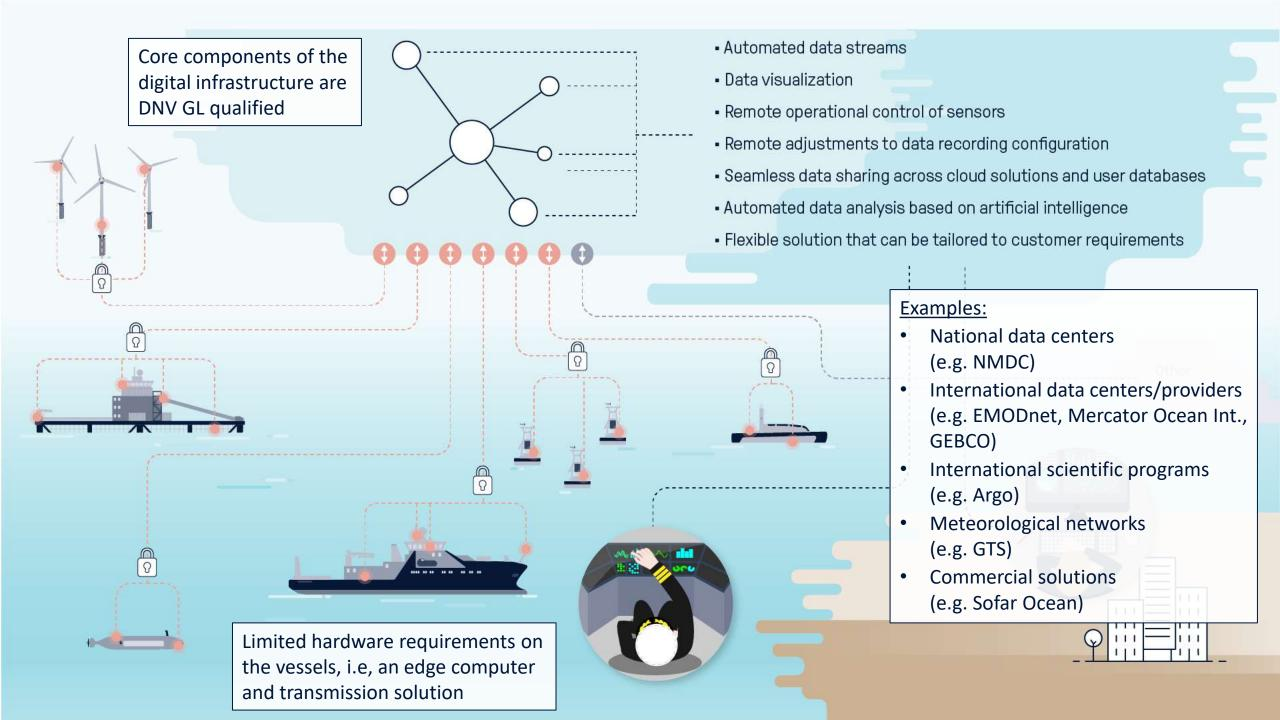
Convert formats,
automate
distribution





Generic System Overview







Blue Insight



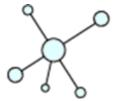
Improved efficiency

- Streamlined data collection
- Automated analysis of large data sets
- Supports time critical tasks



Better collaboration

- Built-in user management for secure & efficient data sharing
- Full ownership & control of data
- Supports decision making processes



Open ecosystem

- No vendor lock-in
- Collaborative ecosystem with APIs for 3rd party integration & interaction
- Usable across platforms, sensors, parameters and marine applications

Seamless acquisition, integration, management, analysis, visualization, contextualization and sharing of ocean data



FerryBox Community Key Value Propositions













Modern concept for onboard data collection

- Onboard: Hardware and operations
- Cloud: Processing, handling, etc.

Enhanced efficiency through the automation of

- Data QC
- Visualizations
- Data transfer and sharing
 - Dissemination
 - Repositories, information services

Service product by the largest marine technology specialist organization in the world

- Reliability
- Data security
- 'Resources on demand'

